

THE POWER GRID/WILDFIRE NEXUS: USING GIS AND REMOTE SENSING TO IDENTIFY VULNERABILITIES



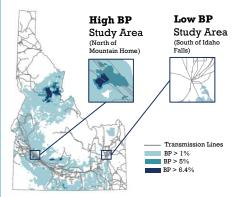
Alyssa Farnes¹, Keith Weber¹, Shiloh Elliot², Christopher Forsgren², Cassie Koerner³, Kathy Araujo³ Idaho State University GIS Training and Research Center¹, Idaho National Laboratory², Boise State University CAES Energy Policy Institute³

BACKGROUND

- Wildfires pose a significant threat to lives, property, and critical energy infrastructure
- A number of large wildfires were started by the electrical power grid in recent years
- As a result of wildfires or the risk of wildfire, utilities must manage unplanned or preemptive power outages
- **Goal**: develop a power grid/wildfire database to identify areas where the power grid is most vulnerable to wildfire

INITIAL METHODS


- Two study areas were identified in Idaho based on current wildfire Burn Probability (BP) data
- Both areas had a high density of power grid infrastructure but highly different BP ratings
- Used satellite remote sensing and GIS data analysis to characterize burn probability drivers
- Obtained data from sources like USGS, Idaho Power, Bureau of Reclamation, (scan QR code for all) and examined data using Geographic Information Systems (GIS)



DATA



Precipitation









Elevation High BP Mean Elevation: 1088 m 7.9% Mean Slope Percent



Lightning Strikes



Fire Frequency





FUTURE OUTCOMES

Compared to the Low BP study area, the High BP study area has experienced more fires in the last 70 years, has higher prevalence of cheatgrass, and is on average windier and drier. Future work will focus on: Completing a thorough literature 1 review summary paper Developing a Power 2 Grid/Wildfire nexus geodatabase Preparing a manuscript for 3 submission to a targeted peerreviewed journal by end of 2022 By evaluating these variables within each study area, comparisons will be made and conclusions drawn to determine the variable(s) that most influence vulnerability of the power grid to wildfire. The resulting

geodatabase will consolidate information across the fire and energy fields to create a resource that enables land and utility managers to gain actionable information that will support well-informed decisions.

ACKNOWLEDGEMENTS

Funding provided through ISU CAES Seed Funding. Many thanks to Keith Weber and all collaborators for sharing their knowledge, expertise, and support.



Scan to read the full paper and see data sources.

farnalys@isu.edu